

Office of AIDS Programs and Policy

Map Reference Book



Mike Janson, MPH Research Manager

Ricardo Contreras, MPH Researcher

Michael Green, PhD, MHSA Chief

Planning & Research Division

Table of Contents

Background				
Maps				
1.	AIDS Case Rates (2007)	AIDS case rates diagnosed in 2007 by Health District		
2.	AIDS Cases (2007)	AIDS cases diagnosed in 2007 by Health District	*	
3.	AIDS Cases, Cumulative (2007)	Cumulative AIDS cases by Health District as of 2007		
4.	Care Medical Providers (2005)	Care Medical Providers (geocoded)		
5.	Health Education and Risk Reduction (HE/RR) (2006)	All HE/RR provider sites (geocoded)	- And	
6.	Health Stations (2005)	All health station sites (geocoded)	A A A	
7.	HIV Positive Test Incidence by Service Planning Area (SPA) (FY2006)	HIV positive test incidence (number of positive tests compared to estimated total population) by SPA		
8.	HIV Positive Tests, New by Zip Code (FY2006)	Self-identified first-time HIV positive tests by Zip Code	1	
9.	HIV Prevention Plan (2009-13) High-risk Zip Codes	HIV risk profile (multiple risk factors) by Zip Code		
10.	HIV Service Providers (2005)	HIV service provider sites (HCT, HE/RR, Faith-based, Medical, and EIP) (geocoded)		
11.	HIV Testing Sites (2005)	All HIV testing sites including fixed and mobile sites (geocoded)		
12	Hospitals and Comprehensive Care Facilities (2008)	All hospitals and comprehensive care facilities (public & private) (geocoded)		

13. LACHNA Behavioral Risk Groups (2007)	Participants by BRG by SPA of residence		
14. Service Provider Network Medical Services (2005)	All medical provider sites (geocoded)		
15. Service Provider Network Prevention Services (2005)	All prevention service provider sites (geocoded)		
16. Service Provider Network Social Services (2005)	All social service provider sites (geocoded)		
Other Available Maps			
1. Census Tracts (2000)	Census Tract boundaries		
2. Cities (2006)	City boundaries		
3. Health Districts (2002)	Health District boundaries		
4. Service Planning Areas (2002)	Service Planning Area (SPA) boundaries		

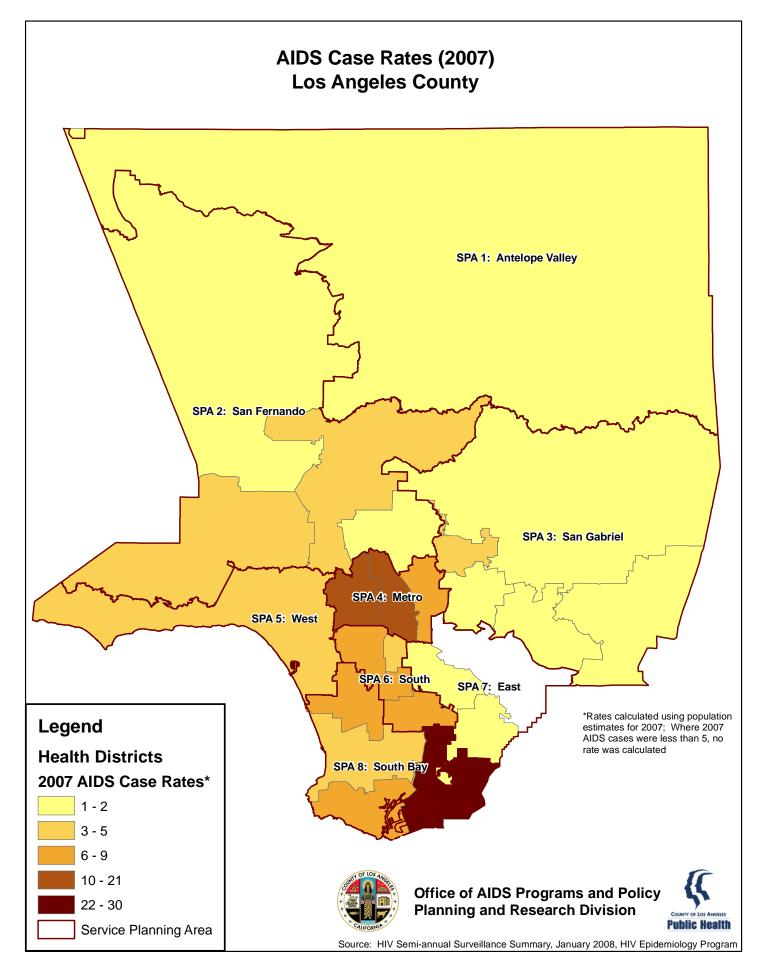
- 5. Supervisorial Districts (2001) Supervisorial District boundaries
- 6. Zip Codes (2006) Zip Code boundaries

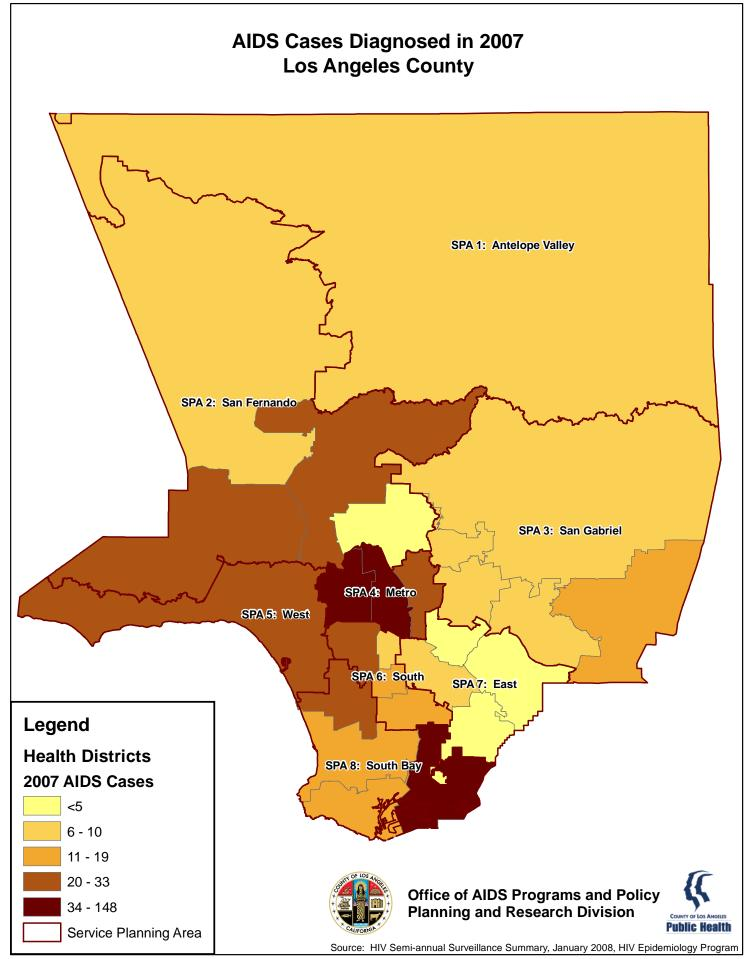
Background

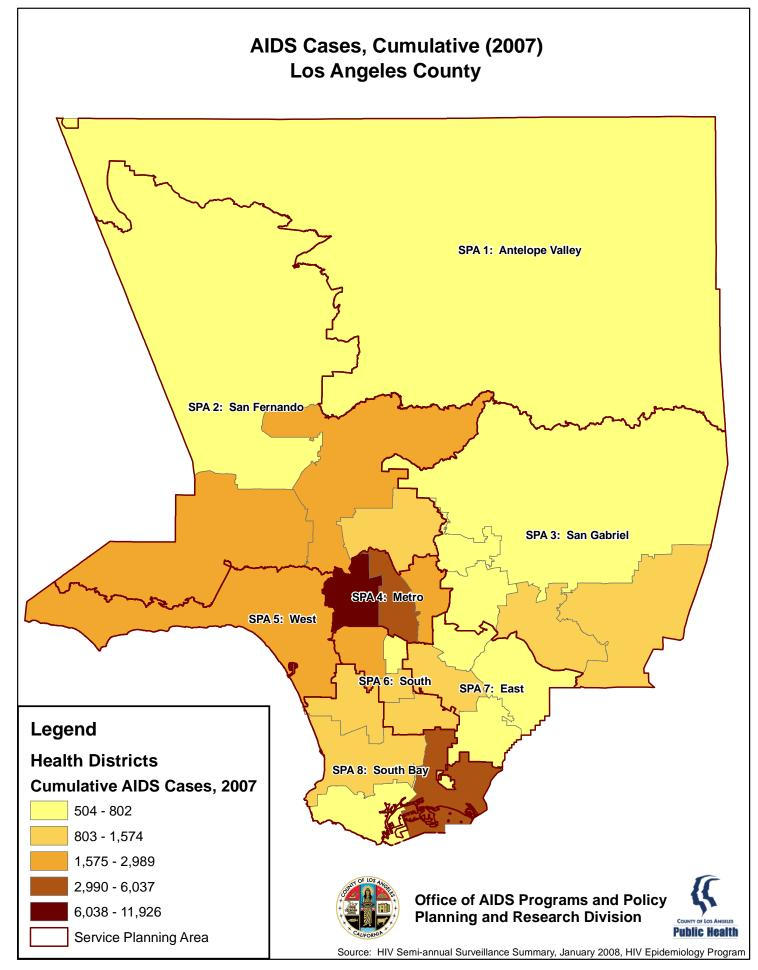
Geographic Information Systems (GIS) are an important tool in the planning for public health services. Office of AIDS Programs and Policy (OAPP) staff have been developing maps using GIS technology since 2004. These maps have been used in conjunction with other data sources to evaluate HIV prevention and treatment services in Los Angeles County. In addition, OAPP has been working collaboratively with the Public Health GIS Users Group (GISUG) to share information and best practices. As a result, OAPP has developed a number of maps showing various HIV risk factors by geographical area as well as the location of HIV service delivery sites. The maps, developed by Planning & Research Division, have been included in this book. The book will be updated regularly as new maps are available.

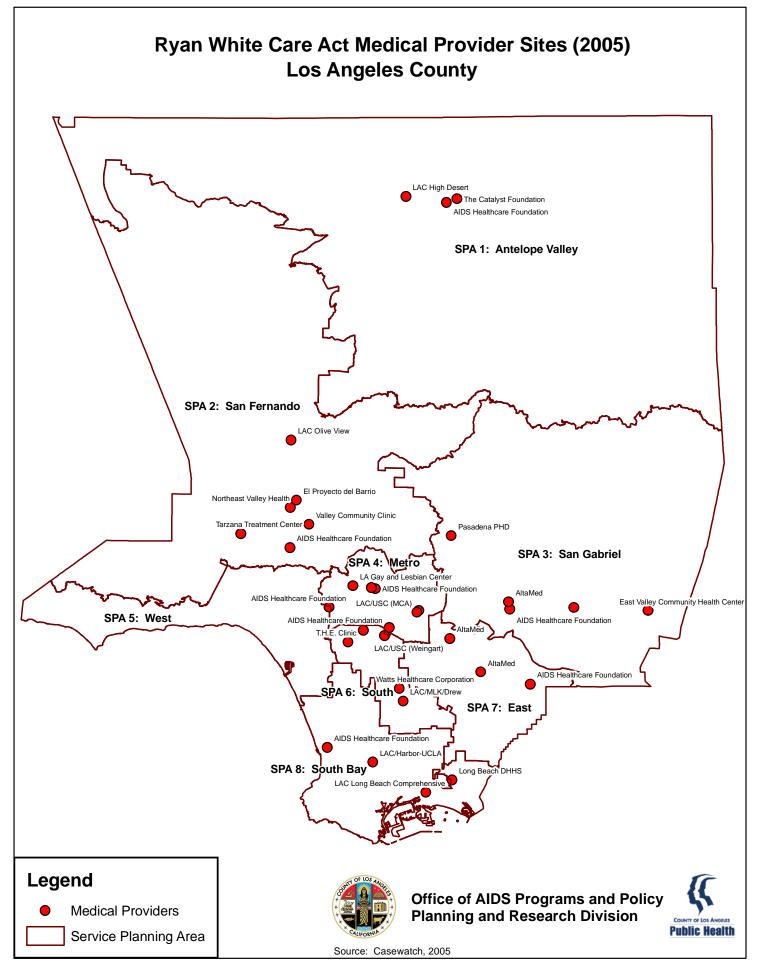
Each map document represents an available map layer and can be overlaid with other layers upon request using the OAPP Planning & Research data request form. For example, HIV prevention service delivery sites can be overlaid with HIV positive tests by zip code. Maps drawn to show the entire boundary of Los Angeles County may not have labels for small features such as service delivery sites or geographical areas including zip code and census tract number when printed on letter size paper. However, the resolution of these features will display on larger sized documents such as presentation posters. Further, smaller geographic areas can show more detailed features including site labels. These data are available upon request. All map documents include a legend and data source and are drawn at 1:600,000 scale.

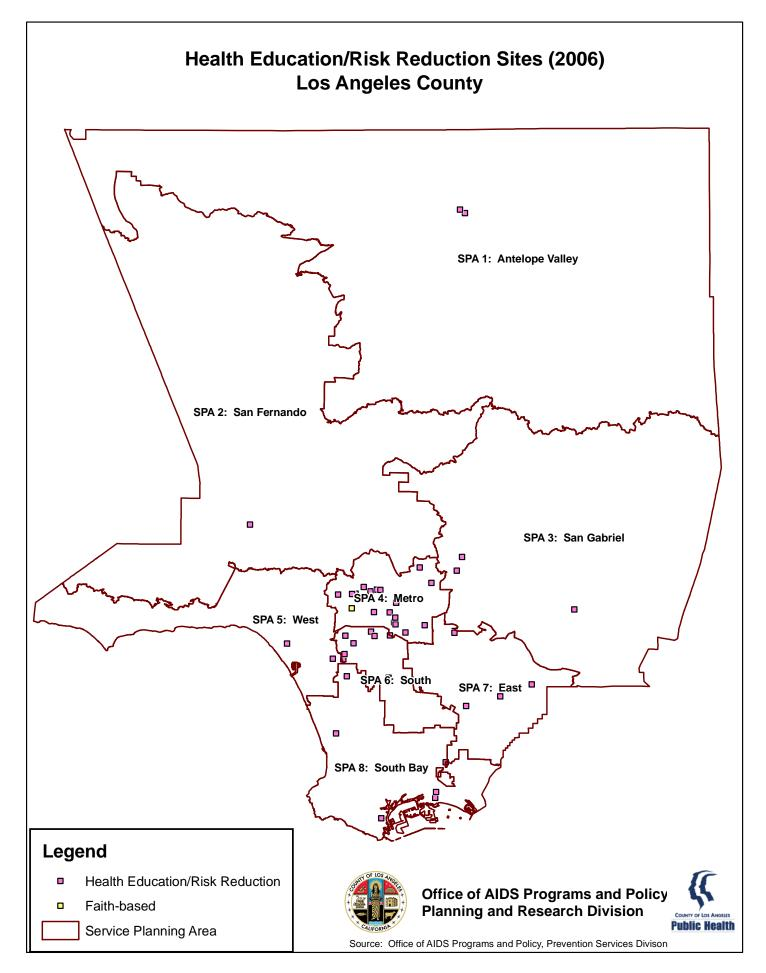
General questions regarding OAPP GIS and mapping activities should be directed to Mike Janson, Planning & Research at <u>mjanson@ph.lacounty.gov</u>. Specific data requests can be obtained by completing the OAPP Planning & Research data request form available on the intranet.

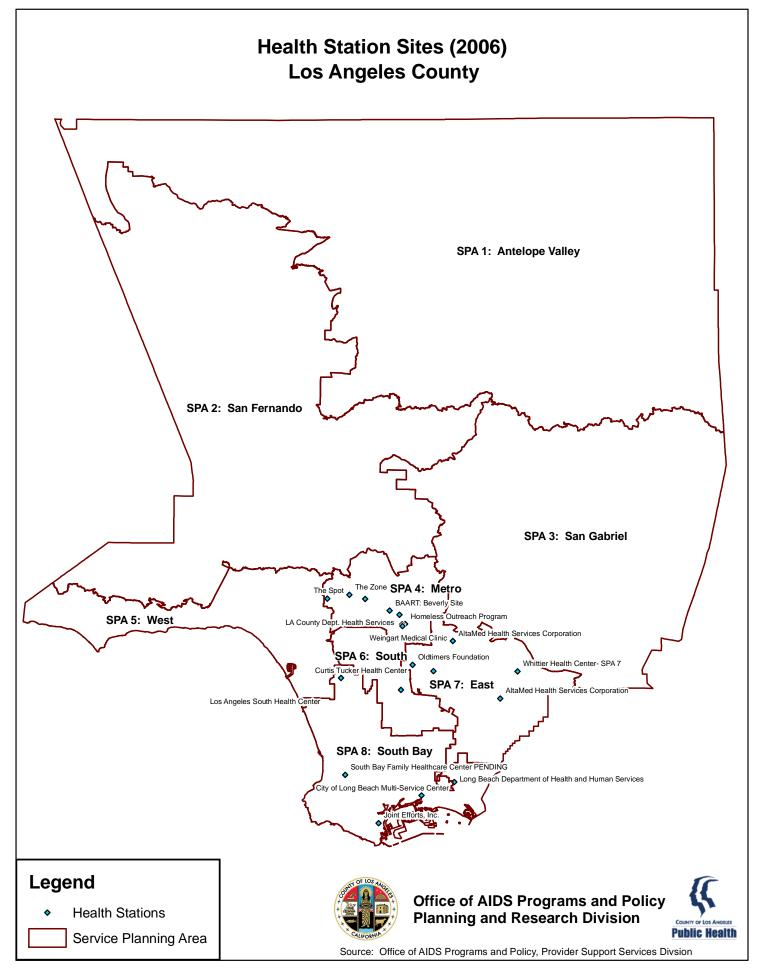


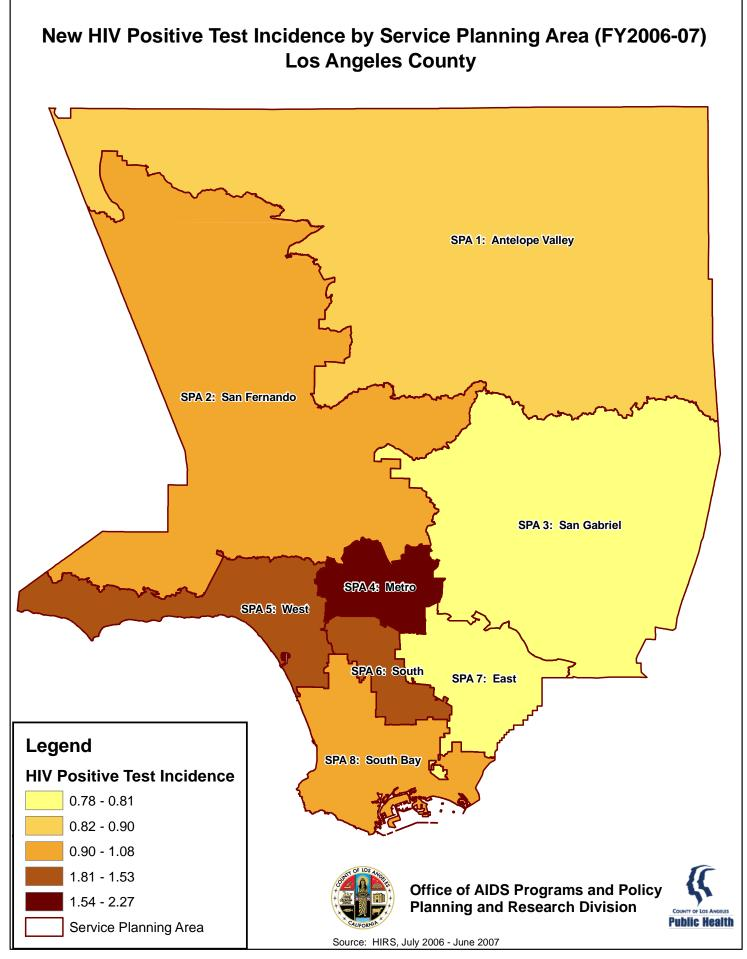


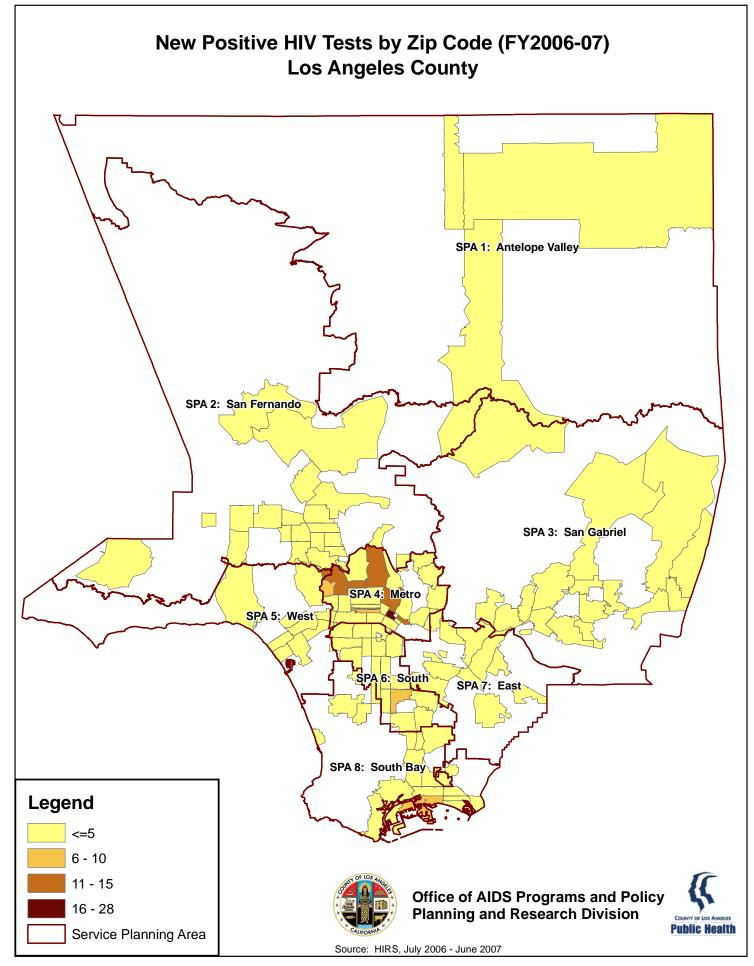


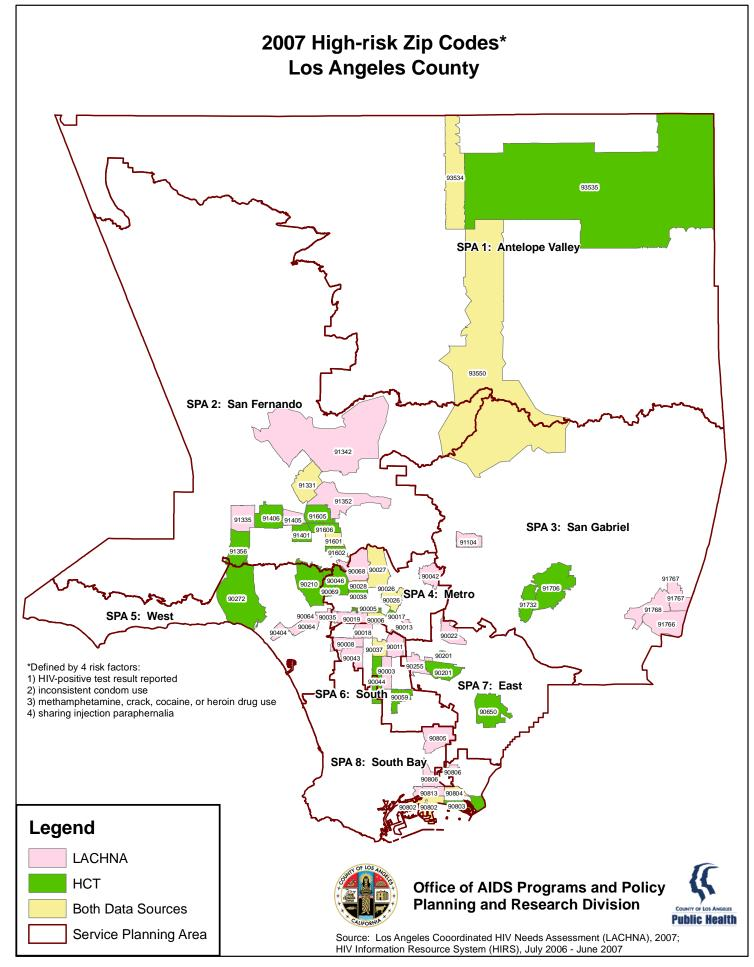


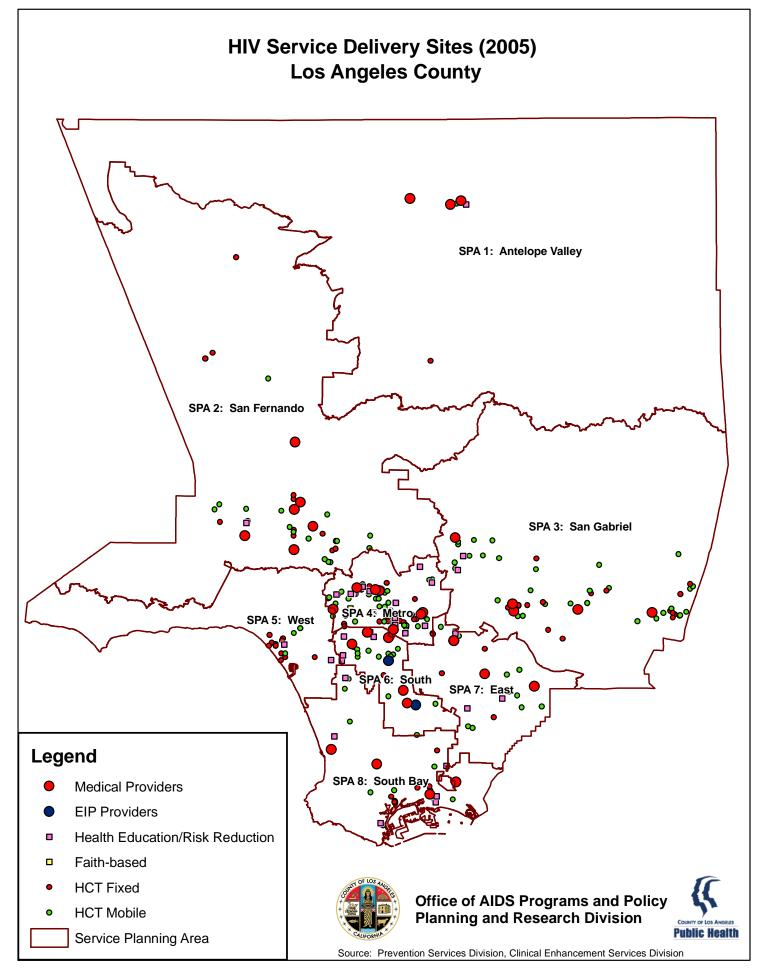


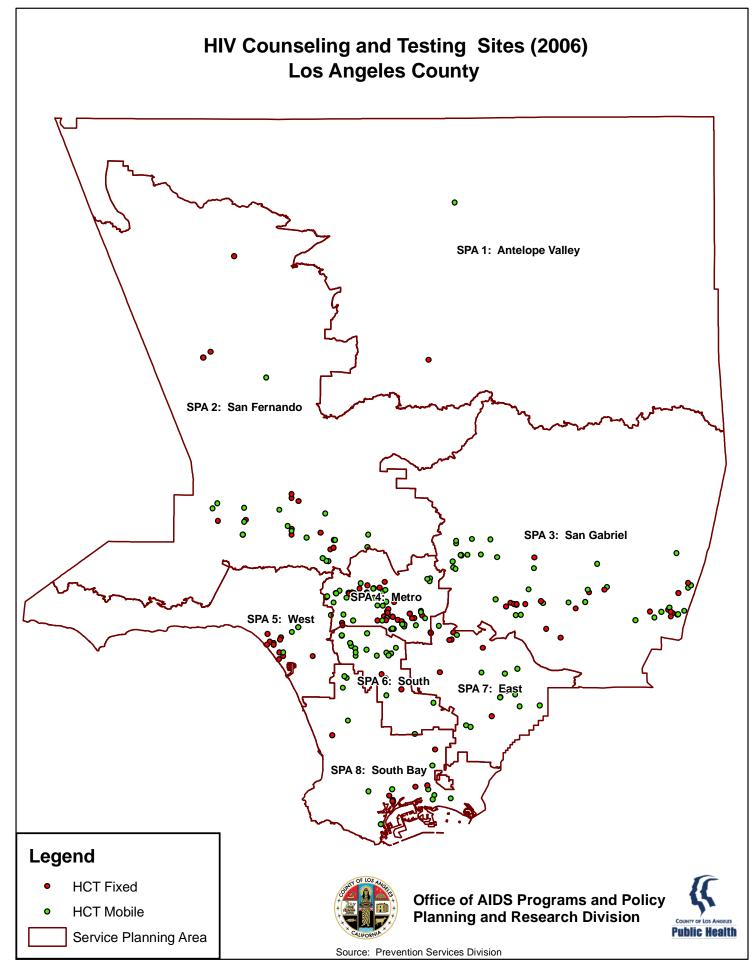


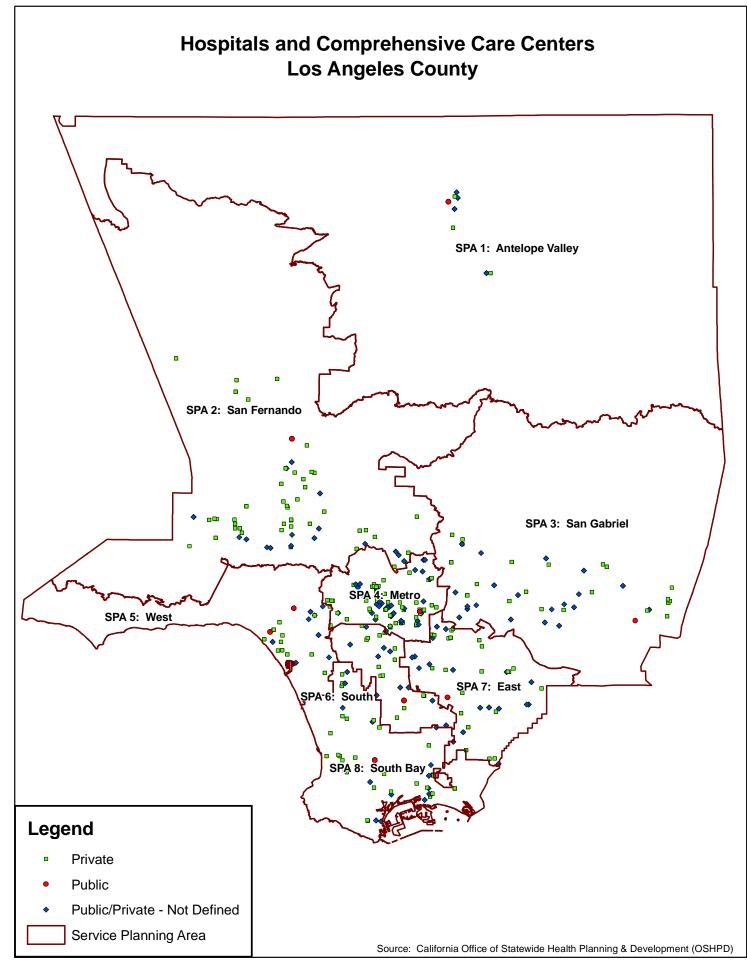


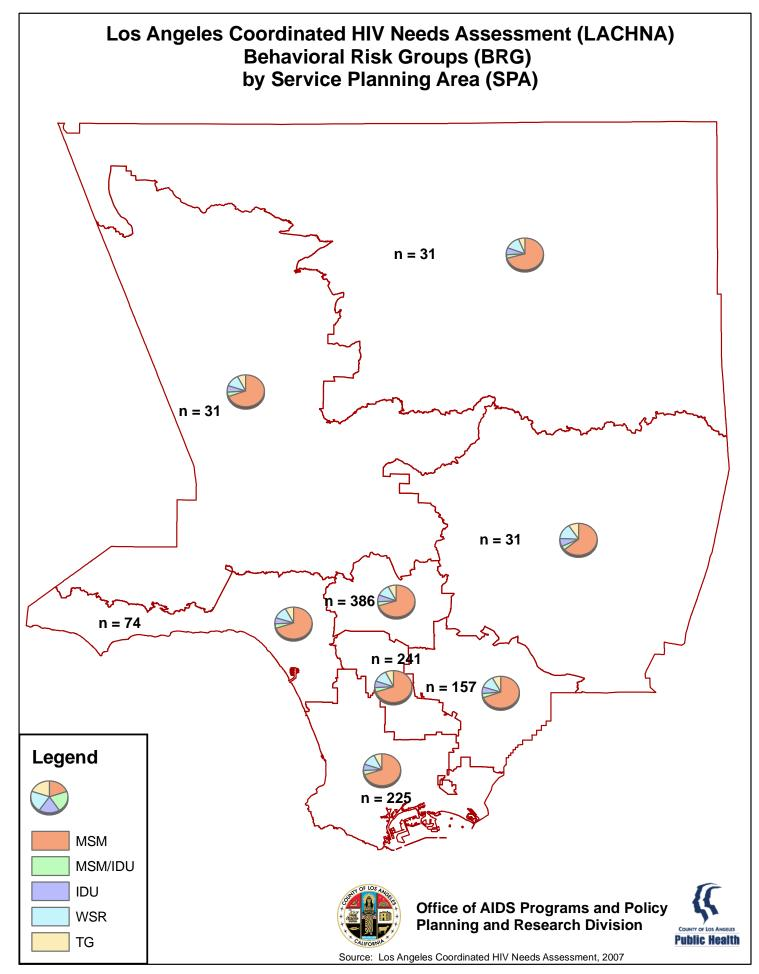












03/31/2008

